

Charles & George 180 George St, Parramatta, NSW Urban Design Analysis Report





Level 2, 364 Kent Street Sydney NSW, Australia 2000 E ——— info@crone.com.au T ——— + 61 2 8295 5300 Meriton Group 19.02.2016

This document contains comprehensive Architectural and Urban Design information, carried out by experienced designers. The report investigates the potential for increased density at the subject site and establishes a future building envelope together with key design parameters that will be used to inform the future development of the site for a high density mixed use scheme.

The building envelope proposal has been developed in a manner that maximises flexibility and encourages innovation during the detailed design phase or competitive design process. It also includes a indicative concept design which considers surrounding amenity and attempts to improve on the potential development outcome that would occur under current applicable controls.

Part One Urban Design Analysis

- 01. Opening statement and contents
- 02. Sydney Context
- 03. Site Location Analysis
- 04. Survey Plan
- 05. Existing Building Street Elevations
- 06. Planning Controls
- 07. Future Vision of Parramatta


Part Two Development Parameters Envelope

- 08. Envelope Massing
- 09. Envelope Plans and 3D Massings
- 10. Envelope Shadows

Part Three Indicative Concept Design

- 11. Design Principles
- 12. Ground Floor Plan
- 13. Typical Podium Plan
- 14. Typical Tower Plan
- 15. Section
- 16. Elevations
- 17. Future Vision of Parramatta 3D Massing
- 18. Development control plan analysis
- 19. Building separation diagrams
- 20. Shadow Diagrams
- 21. Area Schedule
- 22. Photo Montages

01 — Investigation & Analysis



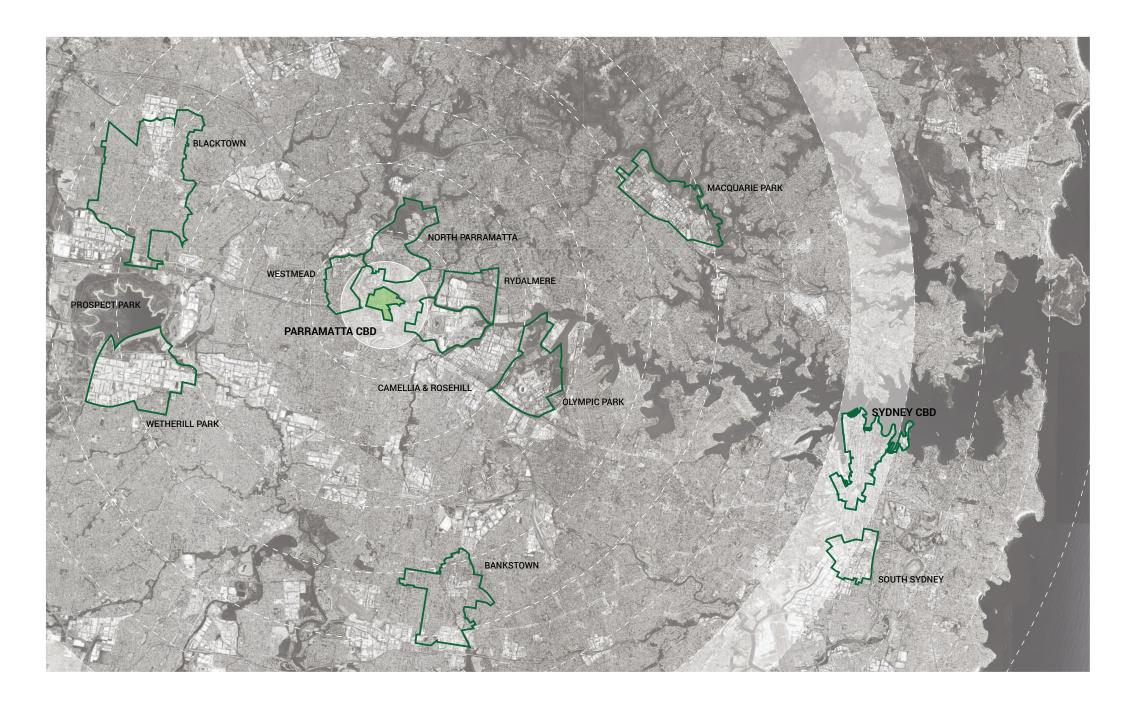


01 — Investigation and Analysis Sydney Context

Parramatta (Post-European settlement) was established 10 months after Sydney Cove in 1788, and was the furthest navigable position inland on the river at a point where saltwater became freshwater. It was essential in providing much needed food for a growing colony. Today, Parramatta is a lively city, a hub of dining, shopping, commerce and entertainment. It is one of Australia's most important economic regions and is regarded as Sydney's second Central Business District. Its location is as important today as it was in 1788, with the centre point of conjunction for major arterials located here.

- East to Sydney via Parramatta Road
- East to Sydney via Parramatta Road
- East to Sydney via Victoria Road
- North to Hornsby via Pennant Hills Road
- NorthWest to the Hawkesbury River via Windsor Road
- Southwest to Liverpool and Camden via Woodville Road
- West to the Blue Mountains via the Great Western Road

Parramatta is in the prime position to capitalise on its important geographic and economic environment. New development can accomodate this through increased density and population and encourage further growth and prosperity.



01 — Investigation and Analysis Site Location Analysis

The subject site has the potential to capitalise on its prime location within the Parramatta City Centre along the Southern Parramatta River foreshore.

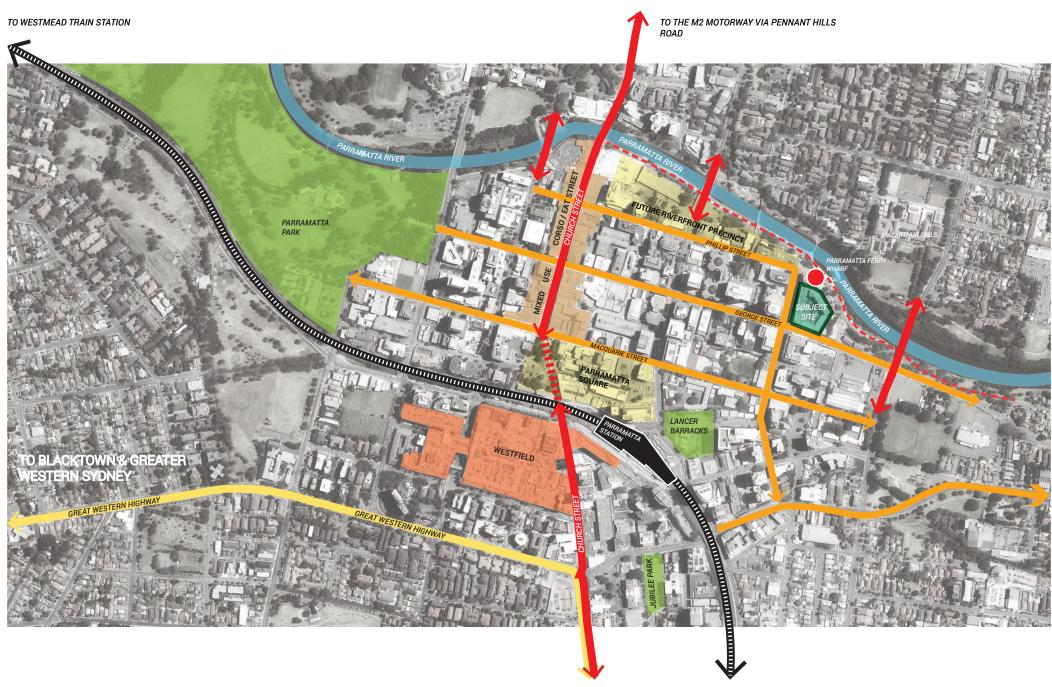
Having main frontages to both Charles and George Streets enables connections to the river, the rail / bus transport hub, major retail such as Westfield and Church Street, and main arterial links to major surrounding suburbs.

The subject site sits adjacent to Parramatta River Ferry Wharf, and foreshore redevelopment zone, the focus of a recent significant urban renewal concept study, and has the potential to complement these future developments.

Distances from subject site to key transport nodes:

Parramatta Station —	800m
Ferry Wharf — — —	50m
Parramatta Square —	650m
James Ruse Drive ——	1.3km
Victoria Road ———	900m
M4 Motorway ———	1.8km

- River foreshore pedestrian path

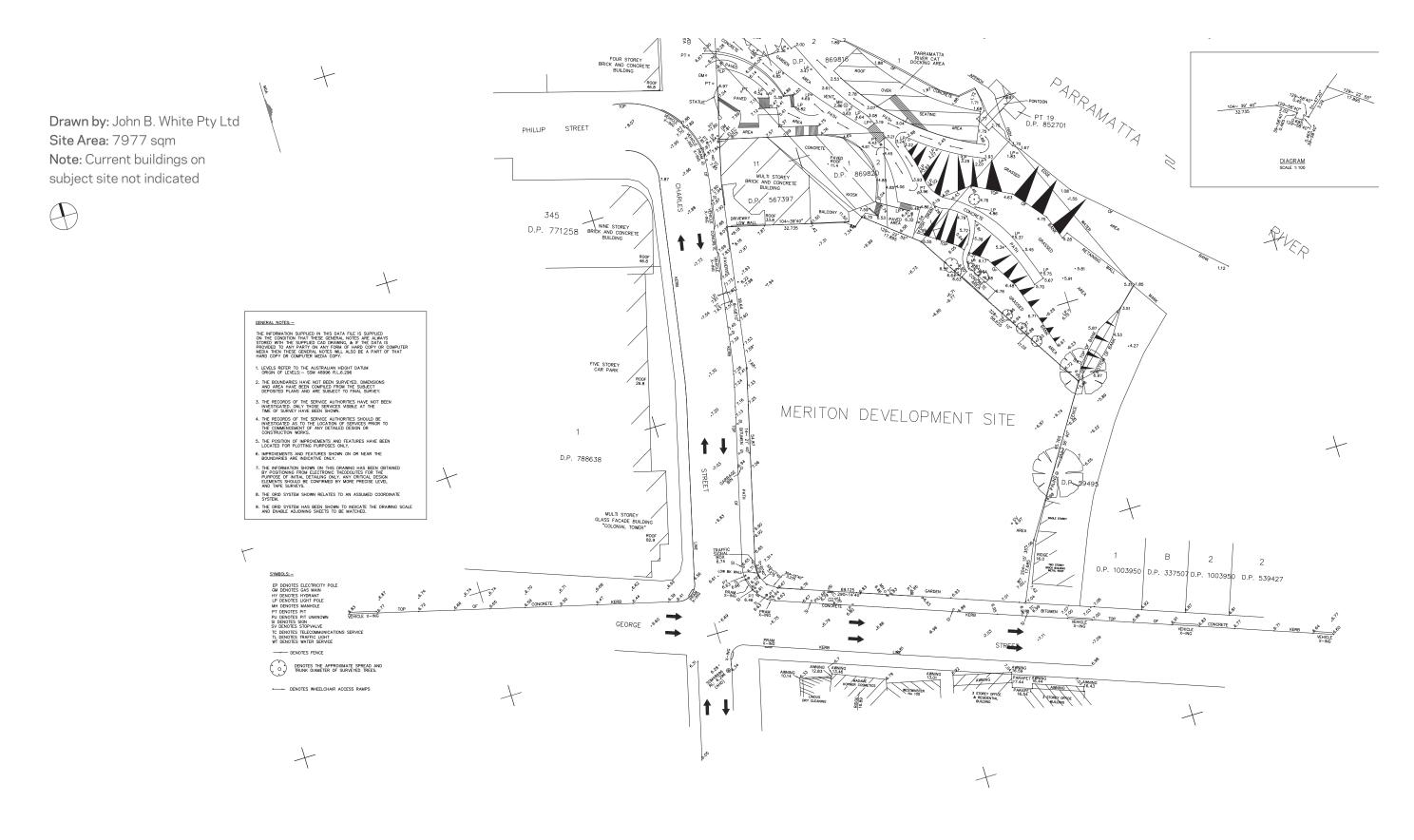


TO THE M4 MOTORWAY LINK TO THE BLUE MOUNTAINS AND SYDNEY CBD

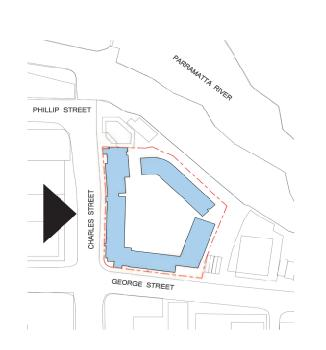


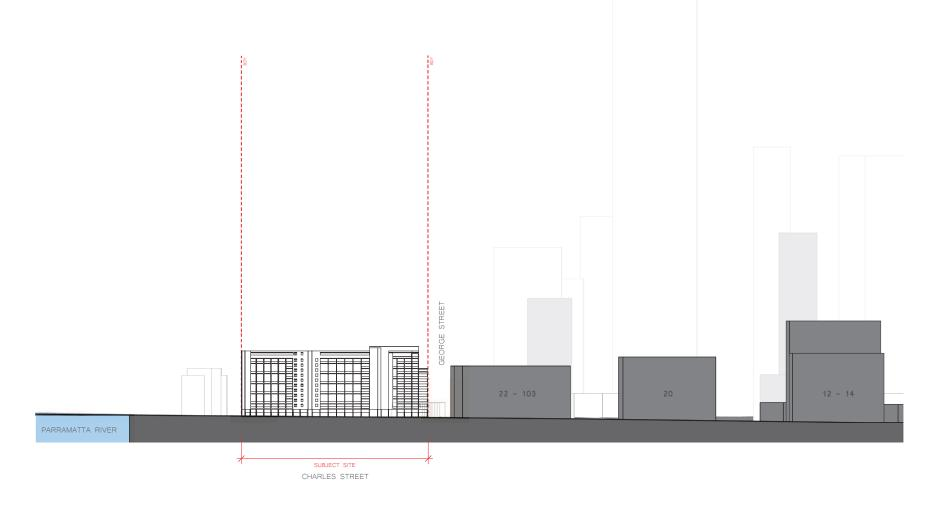
TO HARRIS PARK TRAIN STATION

01 — Investigation & Analysis Survey Plan



01 — Investigation & Analysis Existing Building Street Elevations West Elevation- Charles Street

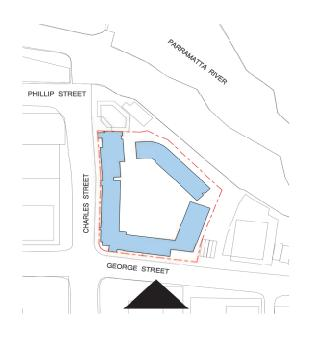


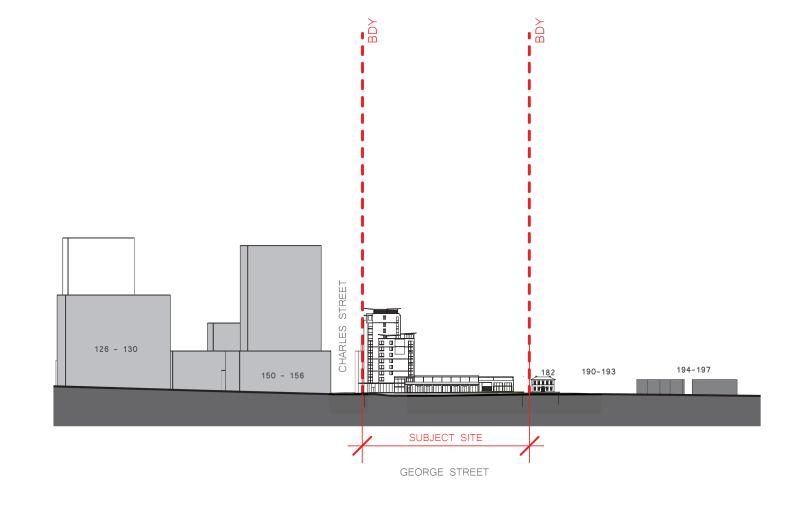


Not to scale

 \bigcirc

01 — Investigation & Analysis Existing Building Street Elevations South Elevation - George Street





Not to scale

 \bigcirc

01 — Investigation & Analysis **Planning Controls**

Architectus Proposal Planning Framework Study

Architectus recently undertook a "City Centre Planning Framework Study" on Parramatta, investigating several opportunities to increase density via amended FSR and Height Control. A common theme in their studies focused around maximising development in the City Core via a broad 10:1 FSR ratio. This aligns with the proposed FSR control across the subject site and will ensure concomitance with the future vision of Parramatta.

Architectus Scenario

Increased FSR, No Height Control Scenario C as found in document Draft Parramatta City Centre Planning Framework Study prepared by Architectus, Iterm 9.4 - Attachment 1, Page 515

Basis Of Scenario

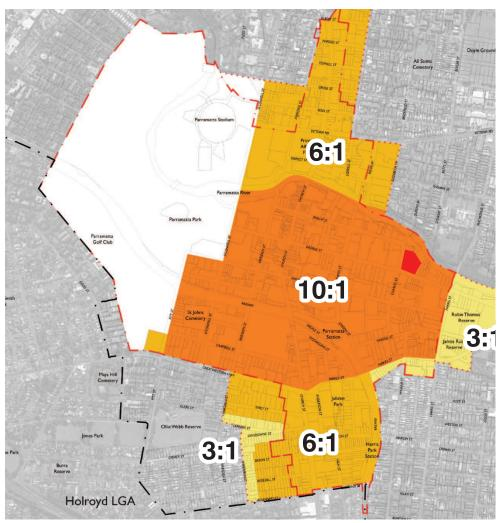
FSR controls have been developed (see diagram right) which are comparable to (slightly less than) those of Central Sydney. These are reduced in outer, transitional areas to acknowledge neighbouring sensitive areas: No height control is provided No solar access control is assumed The existing Commercial Core is retained as the focus for commercial development

Opportunities

Consistent with floor space projections With no height control, towers are encouraged to be taller, slimmer and well separated Tall buildings with gaps between them - consistent with principles of Old Government House and Domain World Heritage site agreement Retains the core of the City Centre as the focus of activity.

Challenges

Delivering appropriate mix of uses Sun access to surroundings



Proposed FSR [Scenario C as found in document Draft Parramatta City Centre Planning Framework Study prepared by Architectus, Iterm 9.4 - Attachment 1, Page 515]

01 — Investigation & Analysis Planning Controls - Local Environment Plan Parramatta City Centre LEP 2007

FSR and Height Control

Application of the current LEP FSR controls across the site results in a 4:1 ratio. This is not in line with the height and density of surrounding planning proposals and projected future development. Our proposal is to apply a possible 10:1 FSR ratio across the entire site and modify the height control from 36m to 180m to accomodate this increase. These changes would reflect the Architectus Planning Framework Proposal.

Zoning

B4 Mixed Use maintained

Height of Buildings

Request to amend control from 36m to 180m

Key Sites

Request to nominate subject site as a Key Site within the City Centre

Carparking

A maximum of 1 parking space to be provided for every 100m² of gross floor area: Multi dwelling housing 1, 2 and 3 bedrooms: A maximum of 1 parking space to be provided for every dwelling plus 1 parking space to be provided for every 5 dwellings for visitors Shops: A maximum of 1 parking space to be provided for every 30m² of gross floor area Childcare centre: A maximum of 1 carspace to every 4 childcare places Proposed consolidation with Parramatta LEP 2011

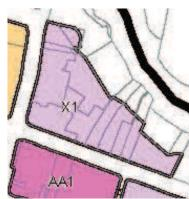
Design Competition

Developments that undergo a design competition and demonstrate design excellence may make an application to achieve a building height and FSR variation by up to 10%. Following the gazettal of Parramatta LEP 2011 Amendment No.10, the variation will increase to 15%

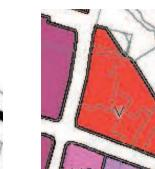
Floor Space Ratio Map

LEP 2007 Floor Space Ration Map - FSR_001

Current FSR 4:1













© 2015 Crone — 180 George St, Parramatta, NSW / Urban Design Analysis Disclaimer: All drawings are based on existing scanned pdfs and other gathered data. All dimensions are indicative only and subject to survey confirmation.

Height of Buildings Map

Current

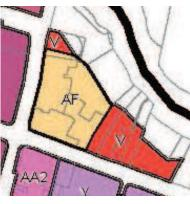
36m



LEP 2007 Height of Buildings Map - HOB 001









01 — Investigation & Analysis Planning Controls - Local Environment Plan Parramatta City Centre LEP 2007

Heritage Zones

182 George Street is a state listed heritage item (Lot 1, DP59495). Proposed building envelope allows for a minimum 6m setback from site boundary to the listed building (Harrisford House).

Airspace Limitation

Proposed building envelope is under the minimum radar terrain clearance chart (RTCC) requirements of 224m AHD.

Flooding Zones

Subject site is excluded from flood prone land.

River Strategy

Subject site faces Parramatta Quay which is a major ferry interchange connecting Sydney to Parramatta. Existing passageway connecting Charles Street to Parramatta Quay is maintained for ease of access. Activation between river and city is maintained at ground level. This could be transformed into an event activation zone by accommodating terraced seating and pedestrian plaza.

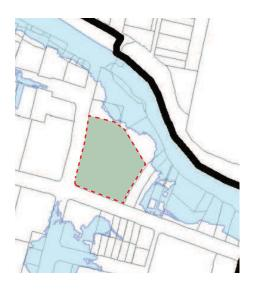
Heritage Zoning Map

LEP 2007 Heritage Map - HER001



Flood Zoning Map

LEP 2007 Flood Prone Land Map - FLD001



River Strategy Map

Built form and structures plan River City Strategy Vol.01 Report by McGregor Coxall



01 — Investigation & Analysis Planning Controls - Development Control Plan Parramatta Development Control Plan 2011

Minium building street frontage

Development parcels are required to have at least one street frontage of 20m or more on land zoned B4 Mixed Use

Building to street alignment and street setbacks

Comply with the street building alignment and front setbacks specified in Figure 4.3.3.1.1

Street and River Frontage Heights and Upper Level Setbacks

Building must comply with the relevant street and river frontage heights and upper level setbacks as shown on Figures 4.3.3.1.3 and 4.3.3.1.11. Podium heights must not exceed both the number of storeys and the height in metres.

In George St, the upper level building setback at the street frontage is required to be 20 m to interpret the historic alignment . The podium is to have a street frontage height of 4 storeys/14m on a nil setback.

Sun Access to Public Spaces

All new buildings are to comply with the sun access plane control established for the Lance Barracks site and Jubilee Park.

Mixed Use Buildings

Retail and business activity should be provided at ground level to support street activation and residential uses should be located above street level.

Building alignemtna and front Setbacks

DCP - Figure 4.3.3.1.1

Street / River **Frontage Heights** DCP - Figure 4.3.3.1.3

Existing and **Desired Links**

DCP - Figure 4.3.3.3.2



0 m setback



min 8 storeys/ 26m 4 storeys/ 14 m

Fig 4.3.3.3.12.C

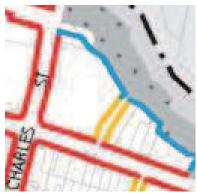


Exisitng arcade / through site link

© 2015 Crone — 180 George St, Parramatta, NSW / Urban Design Analysis Disclaimer: All drawings are based on existing scanned pdfs and other gathered data. All dimensions are indicative only and subject to survey confirmation.

Above Ground **Carparking Frontage** Treatments

DCP - Figure 4.3.3.5.2





GF Parking fully sleeved with active uses Active frontage at GF, screened carparking above GF Screen above ground carparking with active uses

01 — Investigation & Analysis Future Vision of Parramatta - Site plan

Subject Site

Potential Future Developments

- 01. 7 Charles St mixed use
- 02. 48 Macquarie St mixed use
- 03. 328 Church St mixed use
- 04. 61B George St commercial
- 05. Erby Carpark 87,000sqm Commercial
- 06. Horwood Carpark 50,000sqm Commercial

Residential Mixed Use

- 07. Macquarie carpark, 189 Macquarie St 425 apartments & 715 public car spaces
- 08. Riverbank precinct 90,000sqm mixed use
- 09. Meriton, 330 Church St mixed use, 640 apartments
- 10. 184 Geoge St. mixed use
- 11. 109 113 George St.
- 12. 142 154 Macquarie St. 733 apartments, 79,000 residential sqm - 21,000 sqm residential
- 13. Aspire, Parramatta Square 2 500-700 apartments
- 14. 109-113 George St
- **15**. 5-7 Park St
- 16. 189 Macquarie Street, 425 apartments, mixed use

Commercial

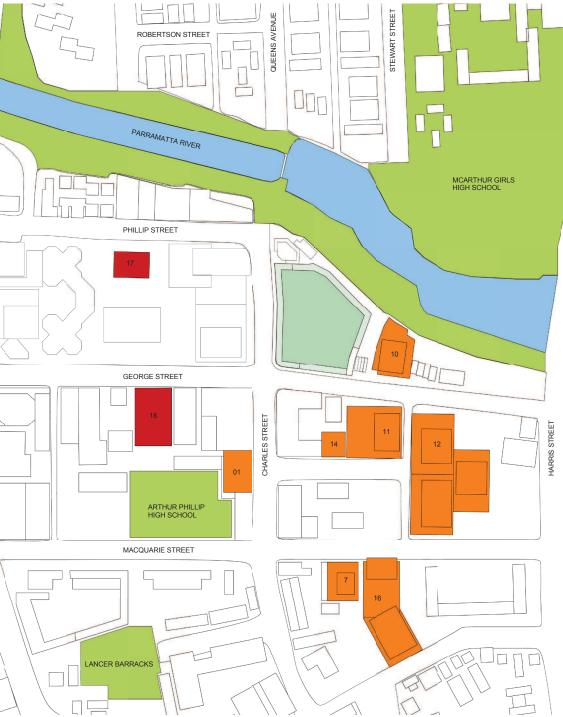
- 17. 105 Phillip St 20,000sqm
- 18. 89 George St 13,000sqm
- 19. Parramatta Square 1 27,000sqm
- 20. Parramatta Square 3 22,000sqm
- 21. Parramatta Square 5 & 6 100,000sqm
- 22. Parramatta Square 4 5,000sqm

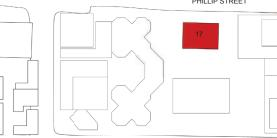
Key Public Features

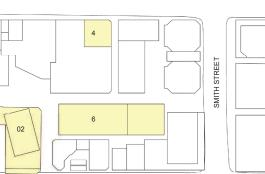
- 23. Public events Square
- 24. New public domain



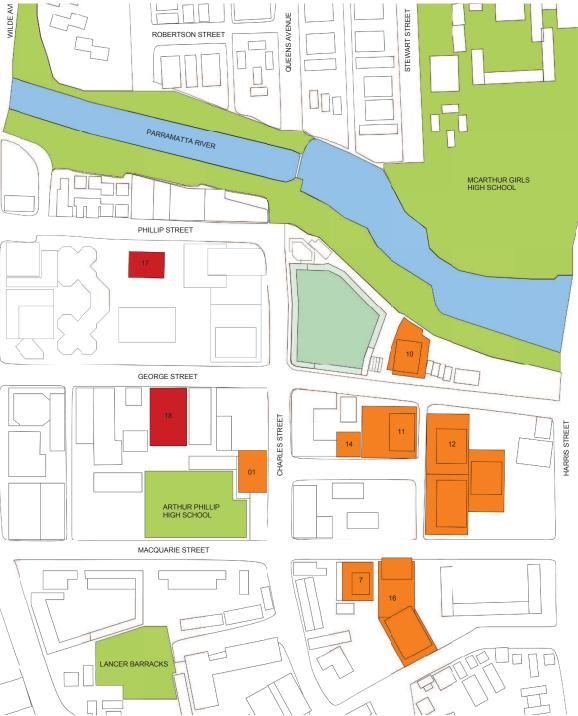
5

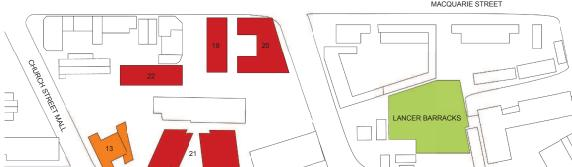













Development Parameters Drawings _____ 02-





02 — Development Parameters Drawings

The massing envelope drawings aim to establish parameters that enable flexibility and innovation during any potential detailed design or competitive design phases.

Some of these parameters include;

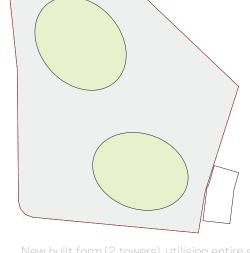
- An opportunity to create a key new built element for Parramatta that will make a positive contribution to the city skyline and will serve as a future landmark.
- Establish active edges for the podium levels to the street and river, whilst integrating the development with its immediate context
- Establish a built form and massing for the tower that responds to future local urban context.
- Provide permeability across the site where required.
- Provide for development flexibility; the envelope can accommodate a variety of tower and podium proportions to address future economic, market and social demands.
- Provide flexibility to retain part of existing serviced apartment blocks.

While potential uses and floorplate levels are noted in the massing envelope drawings, the final mix and individual plate heights will be determined during the detailed design or competitive design processes. This may be an entirely new development or incorporate the existing Charles St apartments.

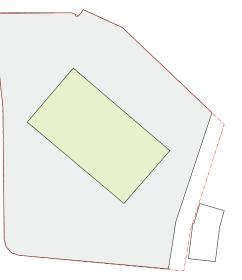
Any final design will need to adhere to the boundaries and limits defined by the building envelope, whilst still achieving suitable building separation, solar amenity, setbacks, appropriately sized tower footprints.

- Basement Plan
- Ground and Podium Plan
- Tower Plan
- Section AA
- North Elevation
- East Elevation
- West Elevation
- South Elevation
- 3D Massing

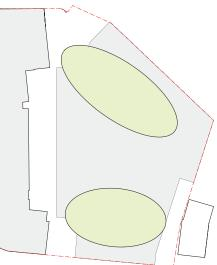




New built form (2 towers) utilising entire site



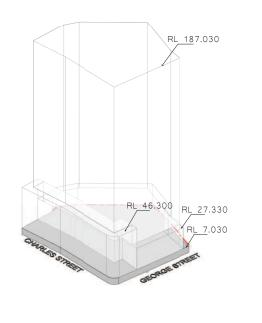
New built form (single tower) utilising entire site

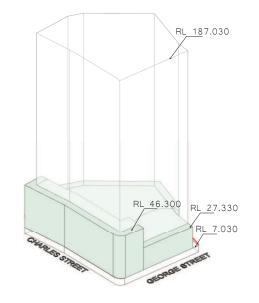


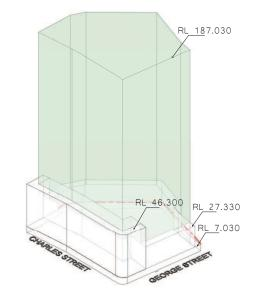
New built form (2 towers) with retained partial service apartments. Shape of current indicative concept design.

02 — Development Parameters Drawings Plans Envelopes











02 — Development Parameters Drawings **Envelope Shadows**

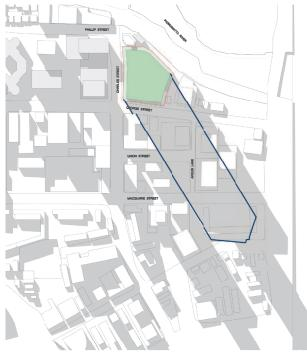
Winter Solstice Shadow Analysis June 21 9am-3pm

An analysis of the planning proposal envelope across the city during mid-winter has been undertaken to ensure no adverse impact occurs. The planning proposal envelope would be considerably larger than an actual development proposal envelope. This is to allow for maximum flexibility at design competition stage. Shadow analysis for the proposed reference design has also been included in this report.

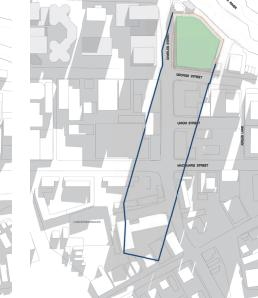
Sun Access Planes

The proposal has zero impact on the solar access planes to Lancer Barracks, Jubilee Park and Parramatta Square between the prescribed times (12pm-2pm mid-winter)

9AM



1PM





10AM



© 2015 Crone — 180 George St, Parramatta, NSW / Urban Design Analysis Disclaimer: All drawings are based on existing scanned pdfs and other gathered data. All dimensions are indicative only and subject to survey confirmation.



12AM

03 — Indicative Concept Design



03 — Indicative Concept Design Design Principles

Indicative Concept Design Principles

The proposed building envelope has sufficient flexibility to accomodate a variety of tower and podium proportions to address any future economic, market and social demands as well as buildability issues. This indicative concept design aims to show that the potential GFA can be achieved within the proposed building envelope while satisfying requirements for an effective design.

Some preliminary design principles which have informed this indicative concept design include:

01. Maximising Views

The indicative design maximises opportunity for views from all apartments, prioritising immediate views of the river and distant views of National Parks and Sydney CBD. South facing apartments would experience immediate views of Parramatta CBD.

02. Setbacks and separation

The indicative tower arrangement and shapes respond to the need for appropriate setbacks and building separation. The design improves on the 6m tower setbacks indicated in the building envelope drawings by providing weighted tower setbacks. 03. Amenity

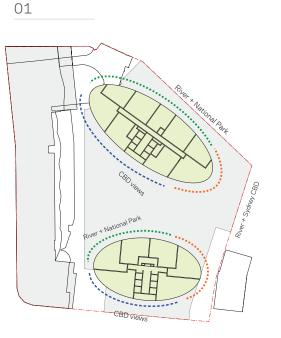
The initial key outcome for the tower arrangement/orientation on the site was to maximise solar amenity to apartments. Th elliptical forms work to maximising solar exposure on the facade. Th ereference deisgn achieves 2hrs of mid-winter sun to 80% of apartments in the towers which helps to offset a number of existing apartments on Charles Street which currently do not achieve 2hrs. The curved forms are also effective in mitigating wind. 04. Podium

The concept design incorporates a 6 storey podium which is seen as a more proportional response to the proposed 180m tower height above. The design incorporates the existing strip of apartments and retail arcade along Charles Street as well as maintaining a green buffer/link along the Eastern edge of the site with an opportunity for an activated connection between George Street and the river promenade

Being an indicative scheme only, the final design and outcome will be subject to a detailed design or competitive design process and subsequently a development approvals process.

Reference design drawings included in this report are:

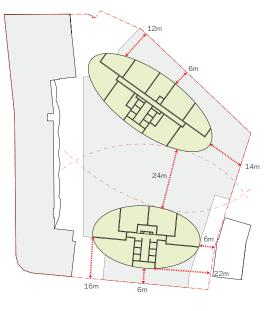
- Ground Plan
- Typical Podium Plan
- Typical Tower Plan
- Section AA
- Area Schedule
- 3D Montage





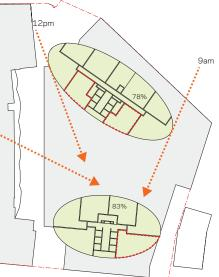






Grour





access



d level public and private access

03 — Indicative Concept Design **Design Principles**

Podium

The podium is anchored by 2 key street frontages and 2 minor frontages, each requiring individual treatment driven by varying conditions.

George Street forms one of the major podium frontages and is a key East West artery in the CBD. It requires a level of openness at ground to encourage high social interactivity. Surrounded by a rich tapestry of diverse forms and scales, it requires a response that is sensitive to its historic context whilst responding to the future scale of the city centre.

Charles Street forms another major frontage and is an important N-S axial link through the city centre and to the Parramatta Ferry Wharf.

The river frontage and Eastern edge will form secondary frontages with the potential to activate these zones through childcare and retail facilities.

The existing serviced apartment building fronting Charles Street currently sits at 13 storeys. As this is a relatively new building, it may be partially retained as part of the future site development. The maximum street frontage height for the North, East and South frontages is proposed at 6 storeys. This allows for a gradual stepping of height difference from West to East rather than an abrupt 30m drop in street frontage heights.

The proposal aims to complement the existing building conditions as well as any future development.









03 — Indicative Concept Design Design Principles

Tower

The height and placement of the towers is justified within the context of Parramatta's new vision for the city. All future developments will have the opportunity to contribute to the renewed city centre and its edges.

Efficiency and flexibility will need to be communicated through the slender articulated form of the towers, while maintaining permeability within the city skyline - the breathing space between the towers.

Improved internal amenity will bring natural light into the building, open and expose the residents to expansive views of Sydney CBD and the Blue Mountains, provide natural cross ventilation, and create communal and outdoor spaces that compliment inner city living. The planning is flexible to foster social wellbeing and balance.

The facade should be aesthetically compatible with commercial tower development within a mixed use zoning.

Residents will enjoy all the conveniences of inner city living – proximity to the work place, access to a vibrant city centre scattered with retail, cafes and restaurants, and modern comforts that come with living in a tower associated with the prestige of design excellence.



03 — Indicative Concept Design Ground Floor Plan



1:1000@A3

03 — Indicative Concept Design Typical Podium Plan

- Sleeve service areas and carpark program with articulated facade that reads as one with the entire podium volume
- Maximise outlook and solar amenity for podium apartments
- Provide appropriate separation to existing apartments on site

Existing Building

Serviced Apartments

New Proposed

 (\mathcal{A})





0 5 15 Scale 1:1000@A3

> © 2015 Crone — 180 George St, Parramatta, NSW / Urban Design Analysis Disclaimer: All drawings are based on existing scanned pdfs and other gathered data. All dimensions are indicative only and subject to survey confirmation.

03 — Indicative Concept Design Typical Tower Plan

- Apartment sizes that adhere to market and ADG recommendations
- Maximise apartment amenity, such as sunlight and cross-ventilation, that adheres to market and SEPP 65 recommendations
- Floorplate size and orientation that encourages two tall, slender towers with minimal Parramatta Square impact.



Existing Building

Roof

New Proposed

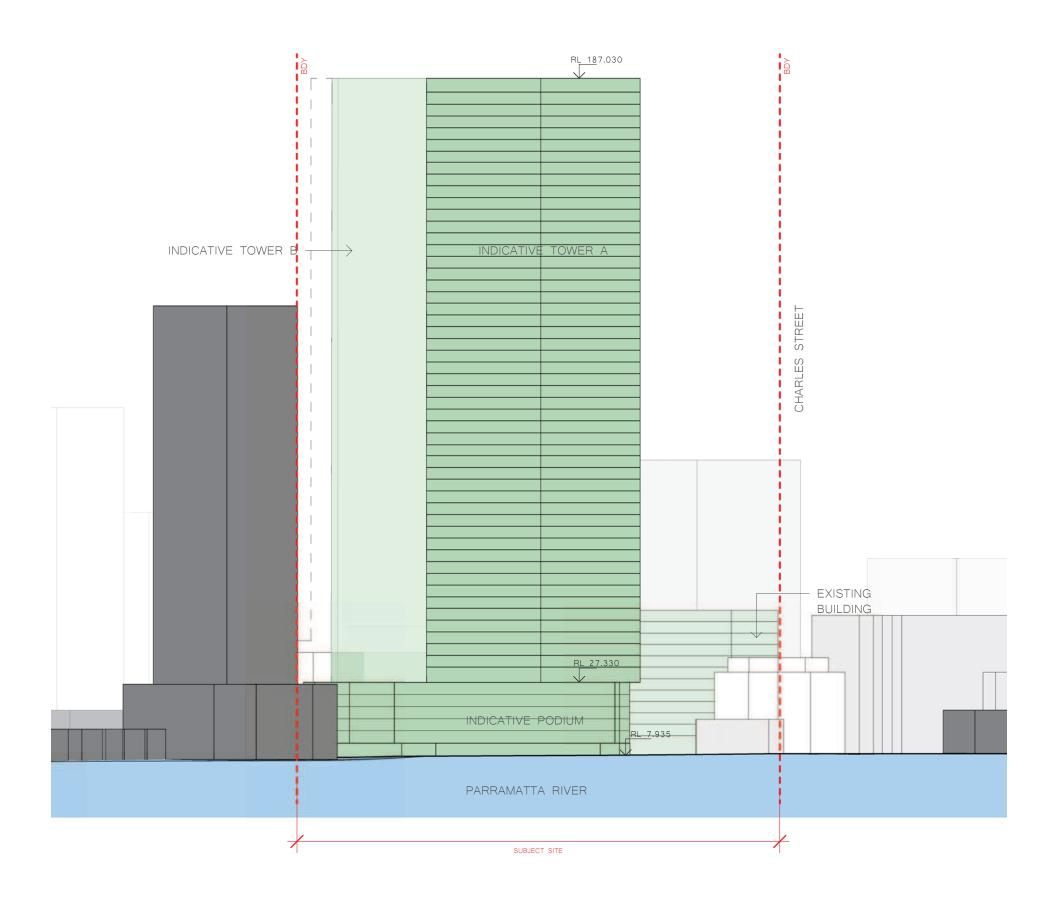




0 5 15

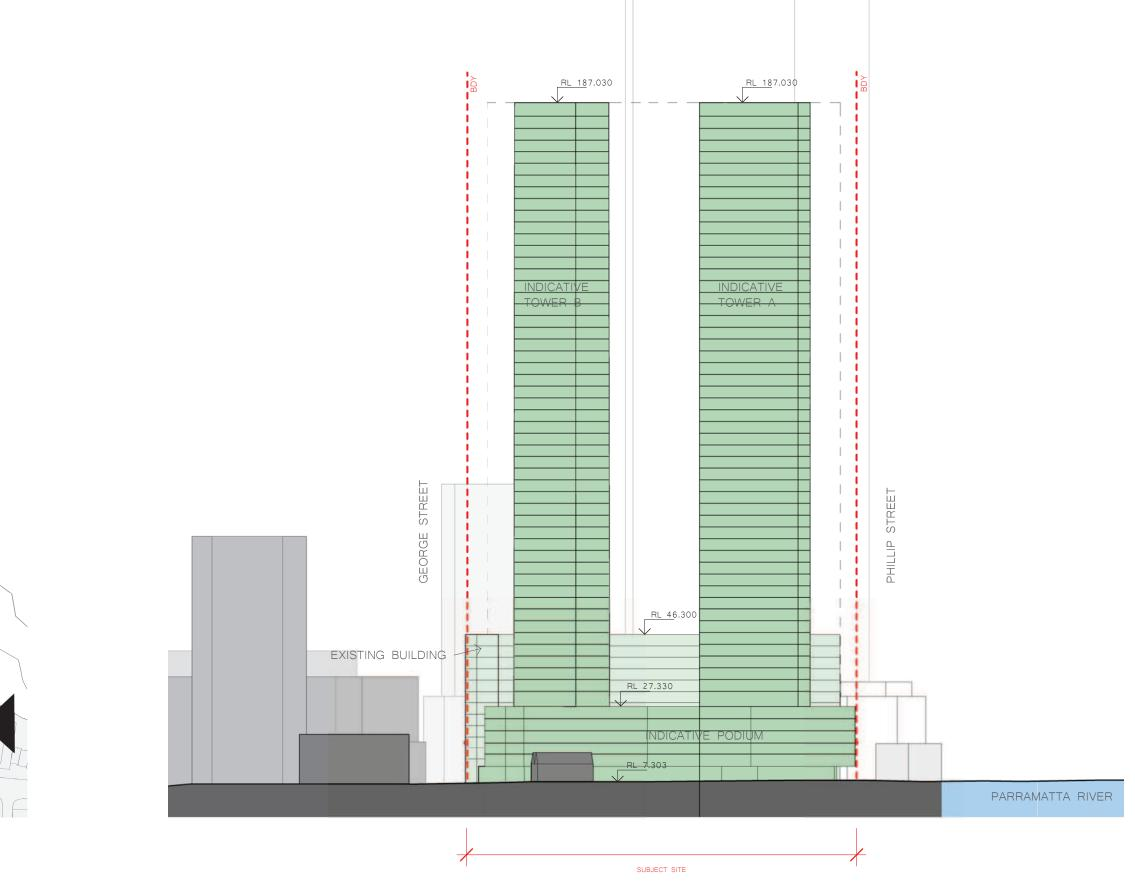
P

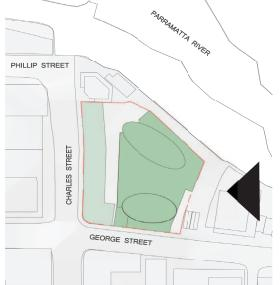
03 — Indicative Concept Design North Elevation





0 5 15 Scale 1:1000@A3 03 — Indicative Concept Design East Elevation





Scale

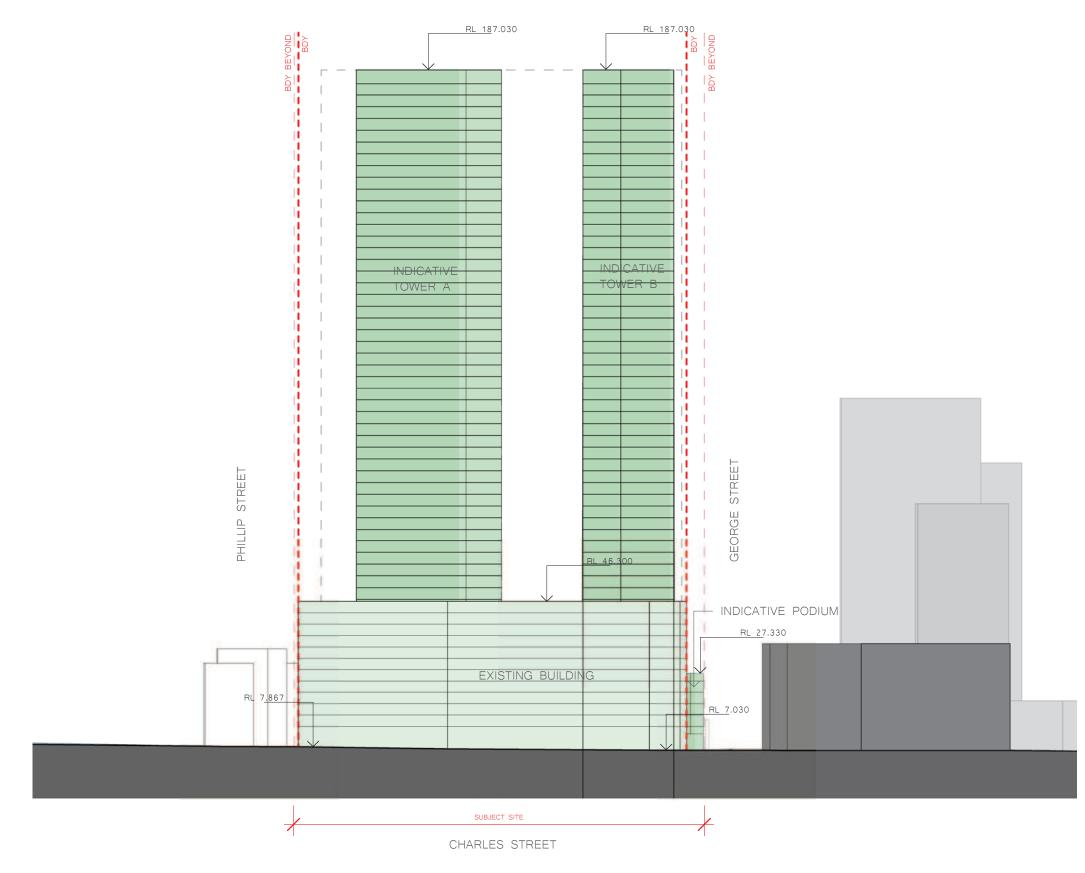
1:1000@A3

0 5 15

 \bigcirc

© 2015 Crone — 180 George St, Parramatta, NSW / Urban Design Analysis Disclaimer: All drawings are based on existing scanned pdfs and other gathered data. All dimensions are indicative only and subject to survey confirmation.

03 — Indicative Concept Design West Elevation





0 5 15 Scale 1:1000@A3 03 — Indicative Concept Design South Elevation



Scale 05 15 1:1000@A3

PHILLIP STREET

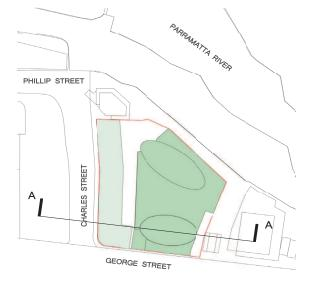
P


STREET

© 2015 Crone — 180 George St, Parramatta, NSW / Urban Design Analysis Disclaimer: All drawings are based on existing scanned pdfs and other gathered data. All dimensions are indicative only and subject to survey confirmation.

03 — Indicative Concept Design Section AA

Whilst there is a consistent elliptical language between the two towers in the reference design which provides an identity for the precinct, there is an intentional offset in the tower heights and footprints to also provide a level of variation.






03 — Indicative Concept Design River Skyline elevation

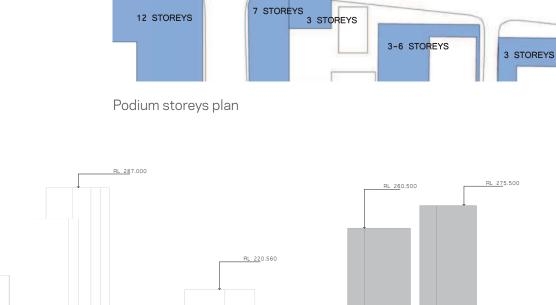
City Skyline Analysis - Parramatta river

A comparative analysis of podium and tower heights has been undertaken across the portion of the city which is relevant to the subject site. The east -west sectional diagram and surrounding plan below identifies the scale of major proposed and existing buildings along the river and reveals the potential density of the city skyline

The proposed 6 storey podium height on the subject site is in keeping with existing and proposed developments which immediately surround the site, particularly the equivalent 5-6 level podium that is proposed on 184 George Street.

The proposed towers are also comfortably placed within the context of current and future development and scale down in height from the future heart of the city, the proposed Parramatta Square development.







GEORGE STREET

10 STOREYS

20 STOREYS

STREET

CHARLES

03 — Indicative Concept Design Future Vision of Parramatta - 3D Massing

Subject Site*

* represents reference design envelope

The reference design sits within a cluster of future mixed use development. When viewed within a possible future vision, the building mass appears to be consistent with this vision.

When compared to the surrounding context of the future vison for Parramatta, a scheme that responds to current FSR controls on the subject site fails to capitalise on its prime location, particularity Parramatta river.

Tower proportion and balance are key factors which will help drive the economic and social potential of Parramatta in the future. The subject site will play an important role in the success of this vision, and requires a development with an appropriate and complimentary mass beyond that allowed under the current controls.

The reference design included in this report begins to respond to these factors in more detail.

NOTE: Surrounding Building Information - Parramatta Future Generation, Investing in Western Sydney, Parramatta City Council, Nov 2014; The "Greenway" Arcade by Willana Assosciates; 11 Hassall Street Height Analysis, Apr 2014 by JBA.



03 — Indicative Concept Design

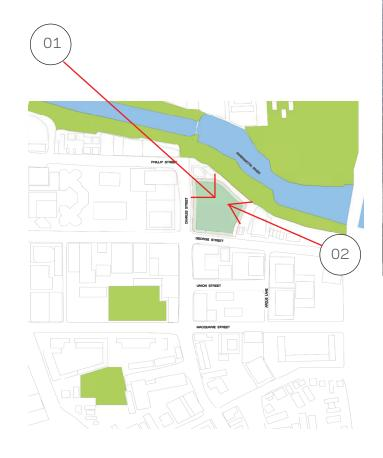
View Corridors


Photo overlays from key view corridors across the city have been undertaken showing the proposed indicative concept design and reference planning envelope.

Indicative Concept Design

Planning Envelope


01. View from Macarthur Street Bridge 02. View from Northern River Promenade (West of site)







02.



03 — Indicative Concept Design

View Corridors


Photo overlays from key view corridors across the city have been undertaken showing the proposed indicative concept design and reference planning envelope.

Indicative Concept Design


Planning Envelope

03. View from Church St and George St corner 04. View from George Street (East of site)





03.



04.

02 — Development Parameters Drawings Development control plan + design principles

Proposed Development Controls Summary

Podium

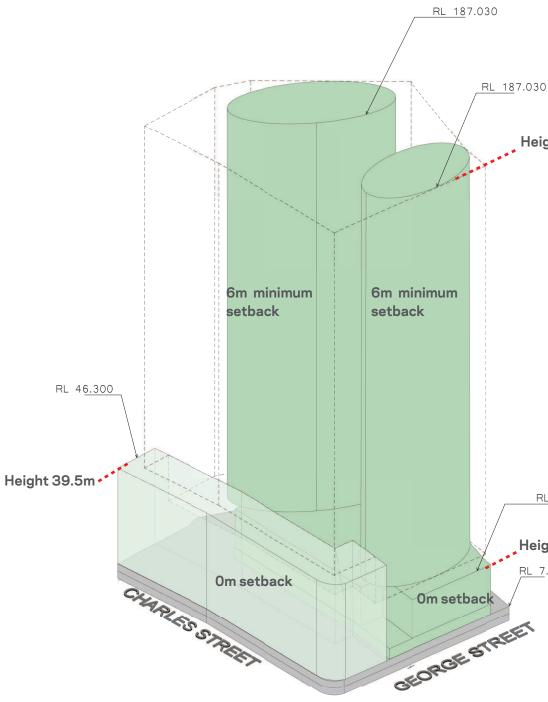
- Om setback to Charles St, George St and river frontage
- 6m setback to Eastern Boundary at Heritage interface
- George Street and river frontage 20m (6 storeys) street frontage height to match neighbouring building
- Charles Street 39.5m (13 storeys) street frontage height
- Above ground parking to be sleeved with residential and retail to street and river frontages

Tower

- 6m setbacks on all boundaries to tower above podium height
- Minimum 24m tower separation
- 180m tower height

Tower Envelope Ground and Podium Envelope **Basement Envelope**





Height 180m

RL 27.330

Height 20m

<u>RL 7</u>.030

02 — Development Parameters Drawings **Building Separation Diagram**

During the analysis process in determining the position of the proposed towers in the reference design, priority was taken in achieving fully compliant tower separation, as this formed the dominant portion of the development.

In doing so, a small portion of the lower levels of the tower are not within the recommended separation distance to the existing Charles St building on the site, if this is chosen to be retained. The Charles St building operates as a serviced apartment complex, so privacy concerns are somewhat abated, especially with the addition of privacy screens to the small portion of the building that is affected.

Changing the internal layouts to non-habitable use in these areas will also relieve privacy concerns.



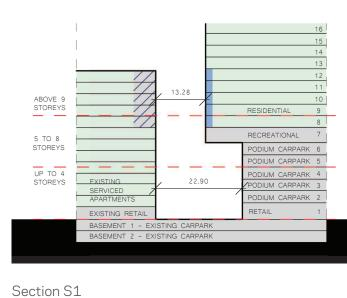
Habitable Room Non Habitable room Privacy Devices Possible Change of Use

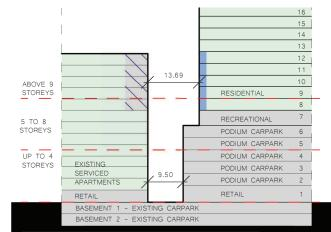


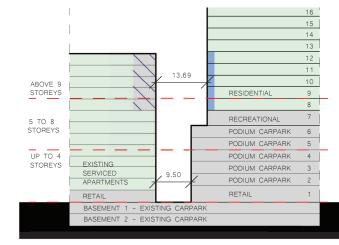


Podium Plan

Towers Plan







Section S2

© 2015 Crone — 180 George St, Parramatta, NSW / Urban Design Analysis Disclaimer: All drawings are based on existing scanned pdfs and other gathered data. All dimensions are indicative only and subject to survey confirmation.







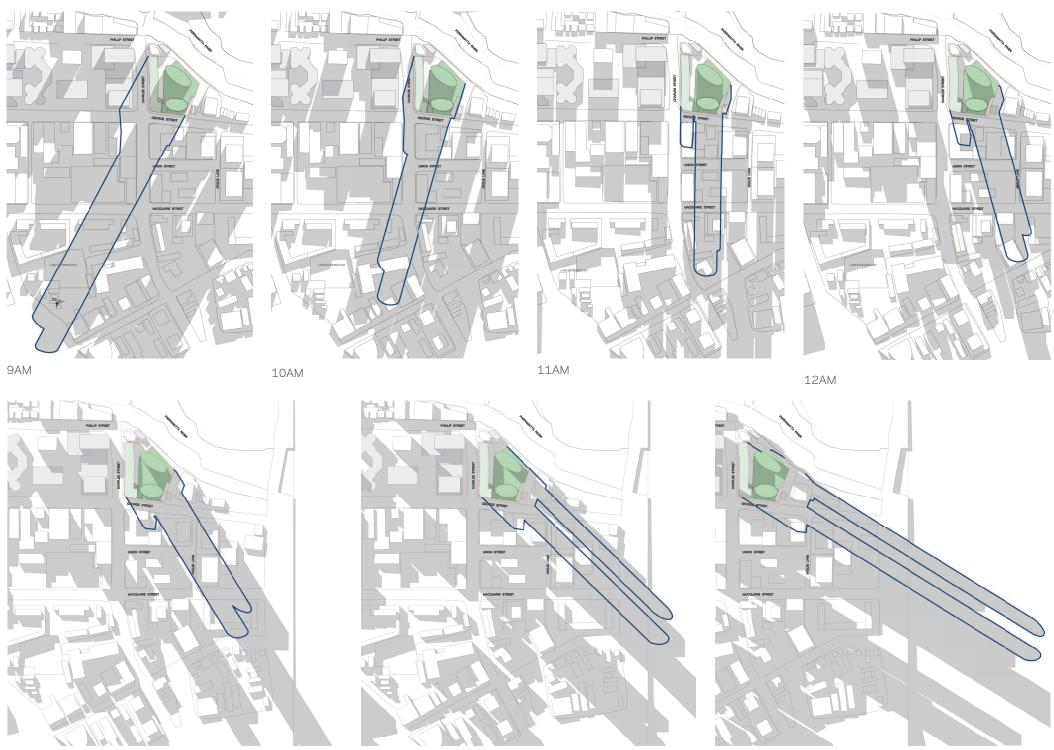
03 — Indicative Concept Design Shadows

Winter Solstice Shadow Analysis June 21 9am-3pm

An analysis of the indicative building design during mid-winter has been undertaken to ensure no adverse impact occurs.

Sun Access Planes

The proposal has zero impact on the solar access planes to Lancer Barracks, Jubilee Park and Parramatta Square between the prescribed times (12pm-2pm mid-winter)



© 2015 Crone — 180 George St, Parramatta, NSW / Urban Design Analysis Disclaimer: All drawings are based on existing scanned pdfs and other gathered data. All dimensions are indicative only and subject to survey confirmation.

2PM

ЗРМ

03 — Indicative Concept Design Area Table

Site Area	7,977 sqm
Permissble FSR (+15%)	11.5 :1
Permissible GFA	91,736 sqm
Existing GFA	13,715 sqm
Proposed GFA	78,017 sqm
TOTAL GFA	91,732 sqm
Difference	-4 sqm

Project		- 44 -		Typology											0.0.00.40
	ge Street, Parrama			Mixed Use Tower		F (0)	1				1				CA3348
Levels	Use	Floor to Floor height (m)	RL (m)	GBA	GFA (exc balcony)	Efficiency	1B	2B	ver A 3B		1B	2B	ver B 3B	_	Cars
Roof	Roof		187.030				16	20	3D		1D	20	3D		Cars
Plant	Plant	3.600	183.430			1									
level 55	Residential	3.200	180.230	1865	1408	0.75	3	4	2	9	0	4	2	6	
level 54	Residential	3.100	177.130	1865	1408	0.75	3	4	2	9	0	4	2	6	
level 53	Residential	3.100	174.030	1865	1408	0.75	3	4	2	9	0	4	2	6	
level 52	Residential	3.100	170.930	1865	1408	0.75	3	4	2	9	0	4	2	6	
level 51	Residential	3.100	167.830	1865	1408	0.75	3	4	2	9	0	4	2	6	
level 50	Residential	3.100	164.730	1865	1408	0.75	3	4	2	9	0	4	2	6	
level 49	Residential	3.100	161.630	1865	1408	0.75	3	4	2	9	0	4	2	6	
level 48	Residential	3.100	158.530	1865	1408	0.75	3	4	2	9	0	4	2	6	
level 47	Residential	3.100	155.430	1865	1408	0.75	3	4	2	9	0	4	2	6	
level 46	Residential	3.100	152.330	1865	1408	0.75	3	4	2	9	0	4	2	6	
level 45	Residential	3.100	149.230	1865	1408	0.75	3	4	2	9	0	4	2	6	
level 44	Residential	3.100	146.130 143.030	1865 1865	1408 1408	0.75 0.75	3	4	2	9	0	4	2	6	
level 43 level 42	Residential Residential	3.100 3.100	143.030	1865	1408	0.75	3	4	2	9	0	4	2 2	6 6	
level 42	Residential	3.100	136.830	1865	1408	0.75	3	4	2	9	0	4	2	6	_
level 40	Residential	3.100	133.730	1865	1408	0.75	3	4	2	9	0	4	2	6	
level 39	Residential	3.100	130.630	1865	1408	0.75	3	4	2	9	0 0	4	2	6	
level 38	Residential	3.100	127.530	1865	1408	0.75	3	4	2	9	0	4	2	6	1
level 37	Residential	3.100	124.430	1865	1408	0.75	3	4	2	9	0	4	2	6	1
level 36	Residential	3.100	121.330	1865	1408	0.75	3	4	2	9	0	4	2	6	
level 35	Residential	3.100	118.230	1865	1408	0.75	3	4	2	9	0	4	2	6	
level 34	Residential	3.100	115.130	1865	1408	0.75	3	4	2	9	0	4	2	6	
level 33	Residential	3.100	112.030	1865	1408	0.75	3	4	2	9	0	4	2	6	
level 32	Residential	3.100	108.930	1865	1408	0.75	3	4	2	9	0	4	2	6	
level 31	Residential	3.100	105.830	1865	1408	0.75	3	4	2	9	0	4	2	6	
level 30 level 29	Residential Residential	3.100 3.100	102.730 99.630	1865 1865	1408 1408	0.75 0.75	3	4	2	9	0	4	2	6 6	ļ
level 29	Residential	3.100	99.030	1865	1408	0.75	3	4	2	9	0	4	2	6	
level 27 (p)	Plant + Residential	3.200	93.330	1865	1408	0.75	3	4	2	8	0	4	2	5	
level 26	Residential	3.100	90.230	1865	1408	0.07	3	4	2	9	0	4	2	6	•••••••
level 25	Residential	3.100	87.130	1865	1408	0.75	3	4	2	9	0	4	2	6	
level 24	Residential	3.100	84.030	1865	1408	0.75	3	4	2	9	0	4	2	6	1
level 23	Residential	3.100	80.930	1865	1408	0.75	3	4	2	9	0	4	2	6	1
level 22	Residential	3.100	77.830	1865	1408	0.75	3	4	2	9	0	4	2	6	
level 21	Residential	3.100	74.730	1865	1408	0.75	3	4	2	9	0	4	2	6	
level 20	Residential	3.100	71.630	1865	1408	0.75	3	4	2	9	0	4	2	6	
level 19	Residential	3.100	68.530	1865	1408	0.75	3	4	2	9	0	4	2	6	
level 18	Residential	3.100	65.430	1865	1408	0.75	3	4	2	9	0	4	2	6	
level 17	Residential	3.100	62.330	1865	1408	0.75	3	4	2	9	0	4	2	6	
level 16	Residential	3.100	59.230	1865	1408	0.75	3	4	2	9	0	4	2	6	
level 15 level 14	Residential Residential	3.100 3.100	56.130 53.030	1865 1865	1408 1408	0.75 0.75	3	4	2	9	0	4	2	6 6	
level 14	Residential	3.100	49.930	1865	1408	0.75	3	4	2	9	0	4 4	2	6	
level 12	Residential	3.100	46.830	1865	1408	0.75	3	4	2	9	0	4	2	6	
level 11	Residential	3.100	43.730	1865	1408	0.75	3	4	2	9	0	4	2	6	
level 10	Residential	3.100	40.630	1865	1408	0.75	3	4	2	9	Ŭ Û	4	2	6	1
level 9	Residential	3.100	37.530	1865	1408	0.75	3	4	2	9	0	4	2	6	
level 8	Residential	3.100	34.430	1865	1408	0.75	3	4	2	9	0	4	2	6	
level 7	Residential	3.100	31.330	1865	1408	0.75	3	4	2	9	0	4	2	6	
level 6	Recreational	4.000	27.330	1865	835	0.45	0	0	0	0	0	0	0	0	[]
level 5	Residential/Carpark	3.200	24.130	4450	1247	0.28	2	4	2	8	0	1	2	3	77
level 4	Residential/Carpark	3.200	20.930	4450	1247	0.28	2	4	2	8	0	1	2	3	74
level 3	Residential/Carpark	3.200	17.730	4450	1247	0.28	2	4	2	8	0	1	2	3	74 74
level 2	Residential/Carpark	3.200	14.530	4450	1247	0.28	2	4	2	8	0	1	2	3	74 61
level 1	Residential/Carpark	3.200	11.330	4385	1215	0.28	2	4	2	8	0	2	1	3	
Ground	Retail/Childcare Centre		7.030	4170	2147	0.51	0	0	0	0	0	0	0	0	24
level P1	Existing Carpark	3.000	4.030												180 180
level P2	Existing Carpark	3.000	1.030	119,605	78,017	0.65	157	215	108	480	0	201	107	308	744
Total					GFA (exc balcony)	0.65	157	215	108		0 88	201	107	300	744
				GBA	GFA (exc balcony)					1	00				

General Notes: GBA - Gross Building Area - Total Building Area GFA - Gross Floor Area - As per Council Definition All areas and numbers are based on concept drawings and are subject to final design and survey

21	n Sun Aces	s	No Daylight					
Tower A	Tower B	Podium	Tower A	Tower B	Podium			
7	5		0	1				
7	5 5		0	. 1				
7	5		0	1				
7	5		0	1				
7	5 5		0	1 1				
7 7	5		0	1				
7 7	5 5		0 0	1				
7	5 5		0	1				
, 7	5		0	1				
7 7	5		0	1				
7	5 5		0	1				
7 7 7	5 5		0	1				
7	5		0	1	<u> </u>			
7 7	5 5		0	1				
7	5		0	1				
7	5 5		0	1				
7	5		0	1				
7	5		0	1				
7	5		0	1				
/	5		0	1				
7 7	5 5		0 0	1 1				
7	5		0	1				
7	5		0 0	1				
7	5		0	0				
	5		0	1				
7 7	5 5		0 0	1				
7	5		0	1				
7 7	5 5		0	1				
7	5		0	1				
7	5		0	1				
7	5		0	1				
7 7	5 5		0 0	1				
, 7	5		0	1				
7 7 7	5		0	1				
7	5 5		0 0	1				
7 7	5 5		0	1				
7	5		Ŭ 0	. 1				
7	5		0	1				
7	5 5		0 0	1				
······	5		0	1				
		6			5			
		6			5			
		6 6 6			5			
		о 6			5 5			
343	245	30	0	48	25			
78.0%	83.6%	54.5%	0.0%	16.4%	45.5%			
70.0 /0		JH.J /0						
	78.4%		9.3%					

Min required = 70 %

Max. allowed = 15%

03 — Indicative Concept Design Montage





^{© 2015} Crone — 180 George St, Parramatta, NSW / Urban Design Analysis Disclaimer: All drawings are based on existing scanned pdfs and other gathered data. All dimensions are indicative only and subject to survey confirmation.

03 — Indicative Concept Design Montage

View from Macarthur Street Bridge



^{© 2015} Crone — 180 George St, Parramatta, NSW / Urban Design Analysis Disclaimer: All drawings are based on existing scanned pdfs and other gathered data. All dimensions are indicative only and subject to survey confirmation.